भारत सरकार भारत मौसम विज्ञान विभाग मौसम केंद्र, द क्लारेमोंट भवन, चौड़ा मैदान शिमला- 171004

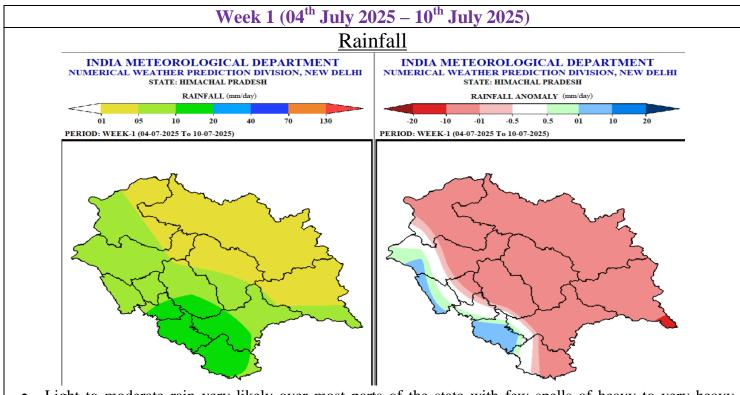


India Meteorological Department
Meteorological Centre
The Claremont Building, Chaura Maidan
Shimla – 171004

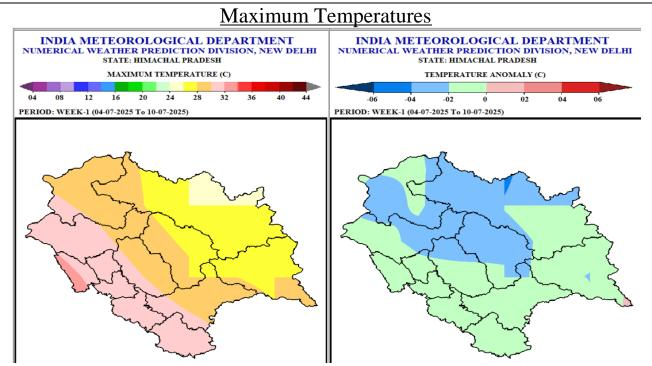
## **Extended Range Weather Forecast**

Date: - 03.07.2025

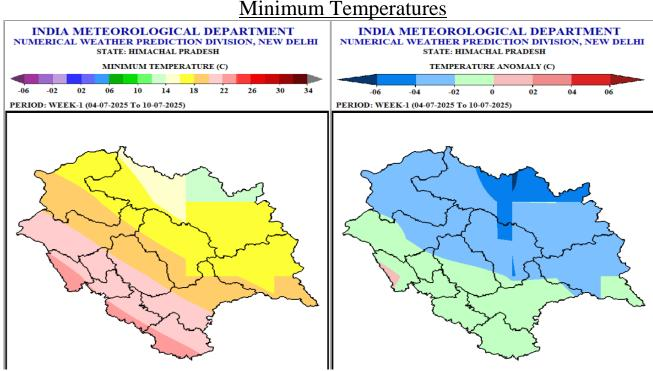
Weather Forecast and Warning for two weeks w.e.f. 04th July, 2025



- Light to moderate rain very likely over most parts of the state with few spells of heavy to very heavy rainfall over parts of low hills/plains & adjoining mid hills of the state during some days of week 1.
- Rainfall anomaly very likely to be normal to above normal over many parts of plains/low hills of the state and normal to below normal over some parts of the mid & high hills of the state in the week 1.



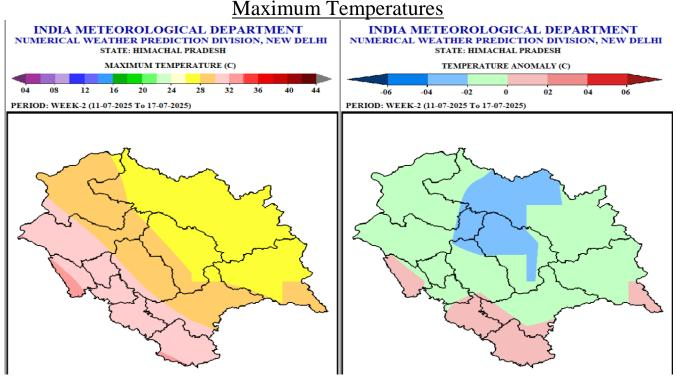
- Maximum Temperatures are very likely to be in the range of 24-30°C over many parts of the high hills; in the range of 28-32°C over most parts of the mid hills and in the range of 30-34°C over most parts of the low hills/plains in the week 1.
- Maximum Temperatures are very likely to be normal to near normal over most parts of the plains/low hills of the state and normal to below normal over many parts of the mid and the high hills of the state in the week 1.



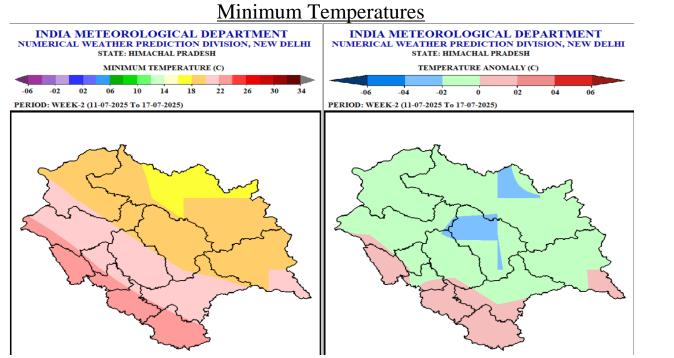
- Minimum Temperatures are very likely to be in the range of 20-24°C over most parts of the low hills/plains; in the range of 16-22°C over most parts of the mid hills and in the range of 12-18°C over many parts of the high hills in the week 1.
- Minimum Temperatures are very likely to be normal to near normal over most parts of the low hills/plains; normal to below normal over most parts of the mid hills and below normal to appreciably below normal over many parts of the high hills of the state except some parts of Kinnaur where normal minimum temperatures are likely in the week 1.

## Week 2 (11<sup>th</sup> July 2025 – 17<sup>th</sup> July 2025) Rainfall INDIA METEOROLOGICAL DEPARTMENT INDIA METEOROLOGICAL DEPARTMENT NUMERICAL WEATHER PREDICTION DIVISION, NEW DELHI NUMERICAL WEATHER PREDICTION DIVISION, NEW DELHI STATE: HIMACHAL PRADESH STATE: HIMACHAL PRADESH RAINFALL (mm/day) RAINFALL ANOMALY (mm/day) 20 01 05 10 130 -20 -10 -01 -0.5 0.5 20 PERIOD: WEEK-2 (11-07-2025 To 17-07-2025) PERIOD: WEEK-2 (11-07-2025 To 17-07-2025)

- Light to moderate rain likely over many parts of the state and isolated heavy rainfall over low hills/plains & adjoining mid hills of the state during some days of week 2.
- Rainfall anomaly likely to be normal to below normal over many parts of the state in the week 2.



- Maximum Temperatures are likely to be in the range of 26-30°C over most parts of the high hills; in the range of 26-32°C over most parts of mid hills and in the range of 30-34°C over most parts of the low hills/plains during many days of week 2.
- Maximum Temperatures are likely to be normal to near normal over most parts of the low hills/plains and normal to below normal over many parts of the mid and the high hills of the state in the week 2.



- Minimum Temperatures are likely to be in the range of 20-24°C over most parts of the low hills/plains; in the range of 18-22°C over most parts of the mid hills and in the range of 16-22°C over many parts of the high hills during week 2.
- Minimum Temperatures are likely to be normal to near normal over many parts of the state except some parts of Kullu and Lahaul-Spiti where below normal minimum temperatures are likely in the week 2.

## Outlook for next 2 weeks

Week	Max. Temp	Min. Temp.	Rainfall Anomaly
Week 3			Low hills/Plains:
18 <sup>th</sup> July to 24 <sup>th</sup> July			Normal to Above
	Normal to Near Normal	Normal to Near Normal	Normal
	Normal to Near Normal	Normal to Near Normal	Mid hills: Normal
			<b><u>High hills:</u></b> Normal to
			Below Normal
Week 4			Low hills/Plains:
25 <sup>th</sup> July to 31 <sup>st</sup> July			Normal to Below
	Normal to Near Normal	Normal to Near Normal	Normal
			Mid hills: Normal
			<b><u>High hills:</u></b> Normal to
			Below Normal

REGION	AREAS/DISTRICTS COVERDED
HIGH HILLS	LAHAUL & SPITI, KINNAUR, CHAMBA, UPPER PARTS OF KULLU AND MANDI DISTRICTS
MIDDLE HILLS	SHIMLA, MANDI, KULLU, SOME PARTS OF CHAMBA( SIHUNTA, CHOWARI AND CHAMBA), MOST PARTS OF SOLAN AND SIRMAUR DISTRICTS
LOW HILLS/PLAINS	UNA, BILASPUR, HAMIRPUR, SOME PARTS OF KANGRA ( NURPUR, JWALA & DEHRA), SOLAN( NALAGARH, BADDI, ARKI & KUNIHAR ) AND SIRMAUR ( NAHAN &
	PAONTA SAHIR) DISTRICTS

Regards Met Centre Shimla

## For latest Weather Bulletin and warnings kindly visit following links

Website: https://mausam.imd.gov.in/shimla/

Facebook: <a href="https://www.facebook.com/profile.php?id=100018411811087">https://www.facebook.com/profile.php?id=100018411811087</a>

Twitter: <a href="https://twitter.com/himachalmausam">https://twitter.com/himachalmausam</a> IG: <a href="https://twitter.com/metcentresml/">www.instagram.com/metcentresml/</a>